

Using data to help people get active

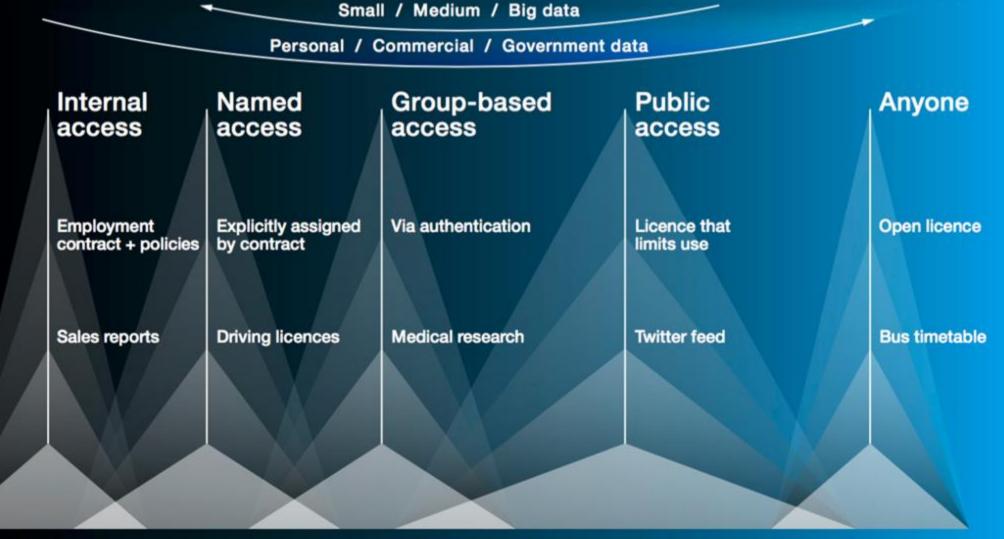







@ 00

The Data Spectrum





Shared



theodi.org/data-spectrum







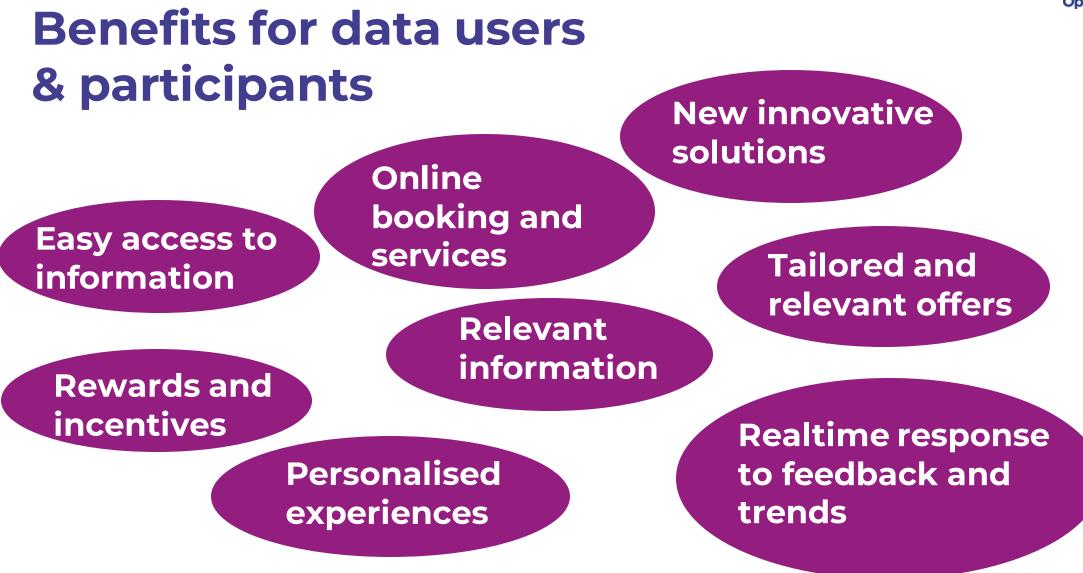
Benefits for activity providers

Increased reach of your activities Your data = up to date, everywhere

Ensured data quality

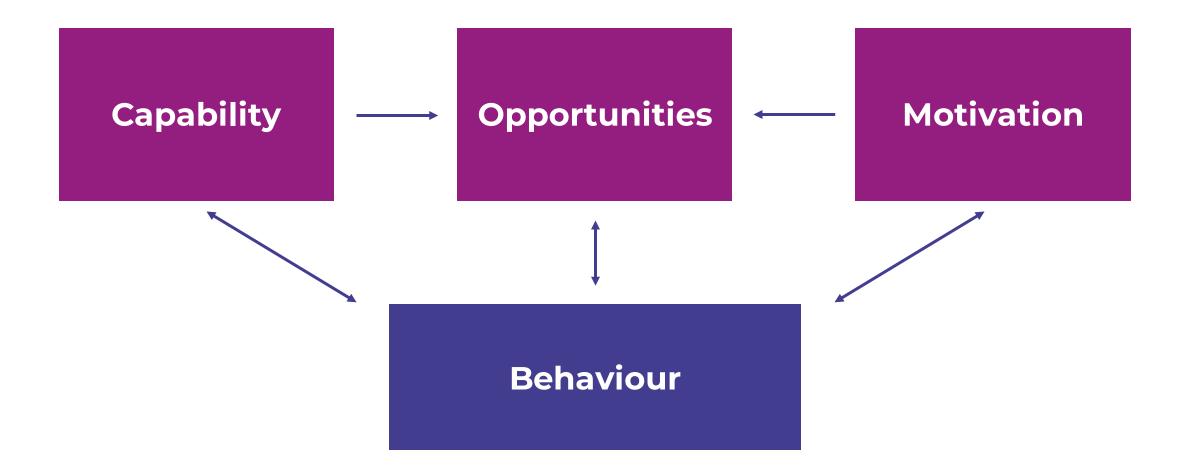
Access to innovative solutions Ability to target different/ harder to reach audiences



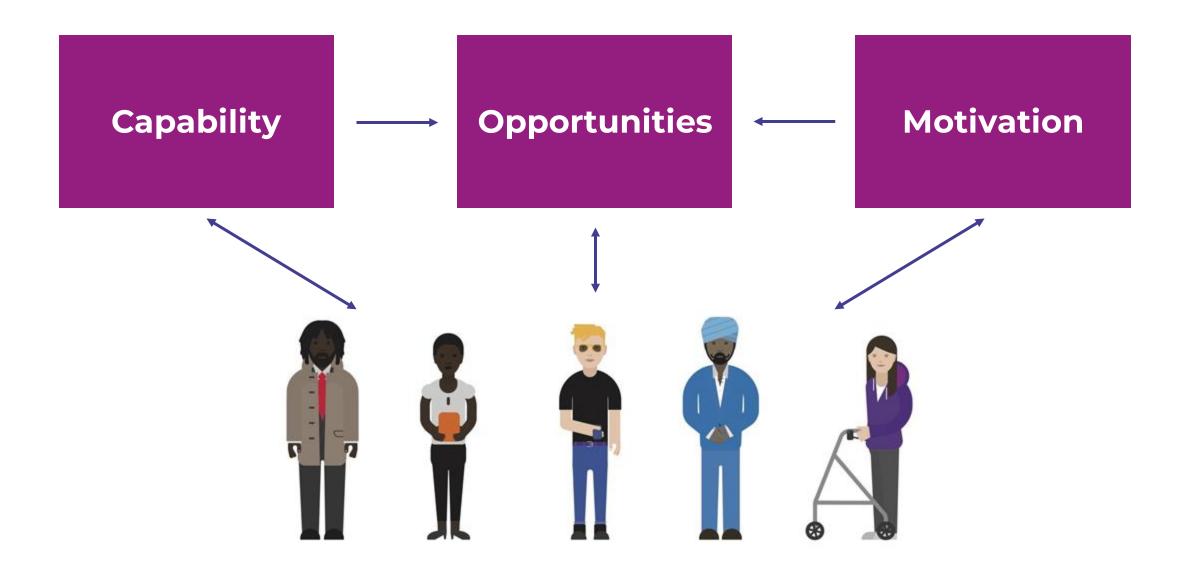


Behaviour change is hard



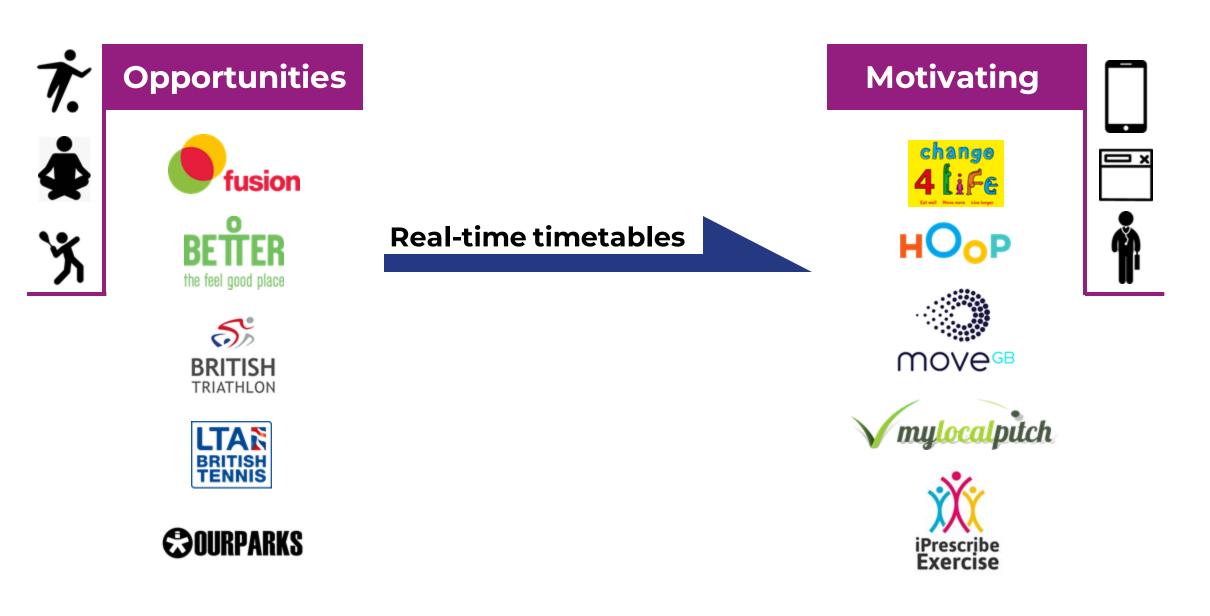












Spending on takeaways grew by 34% between 2009 -2016



Source: The Takeaway Economy Report, 2017

Transport open data creates £130m benefits & savings a year in London

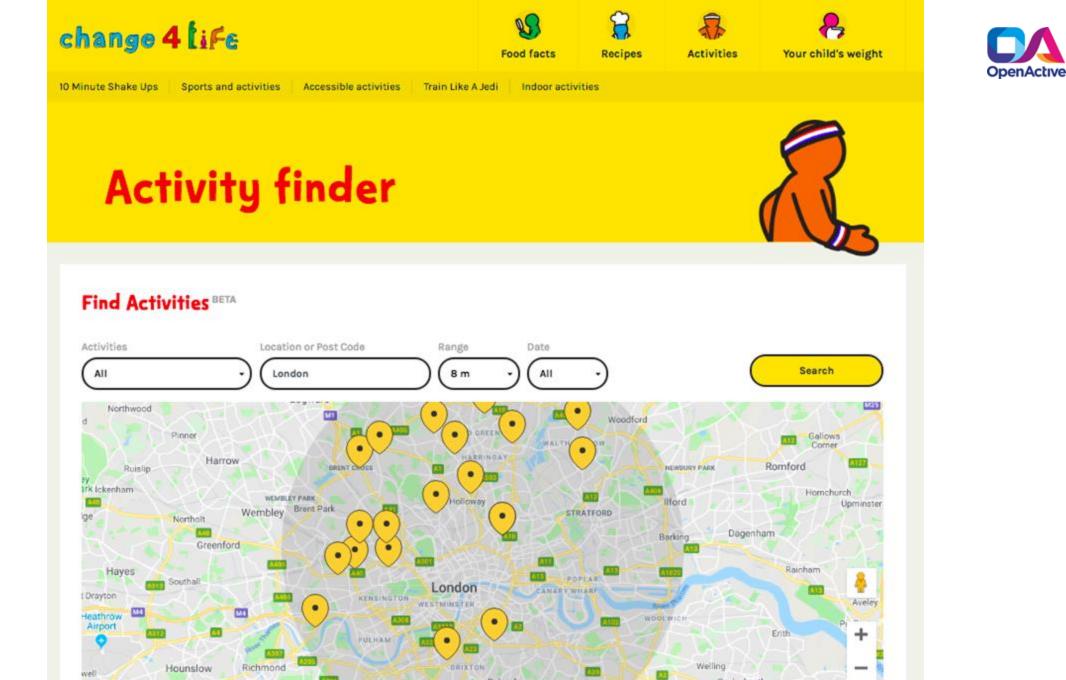




Source: TfL & Deloitte, 2017

More than just making it as easy to book a squash court as a takeaway or a hotel room







That Counts!

Activity Finder

Activity Finder

			List View Map View
		Filters:	
walking		× walking × 20 miles of M25 5LN	
l am looking for:	~	Results 1 to 4 of 4	Session Date Sort By A-Z
Organisations		Nordic Walking For Wellbeing	
Sport or Activity:	~	 ▲ EMD UK ♥ Chorlton Water Park ▲ Tuesday 12th November (13:00 - 14:00) 	
- Any Sport or Activity -	¥	♥ 7.2 miles	
Location:	~		
20 miles • of M25 5LN		Nordic Walking Health Walk	
District:	~	 Friday 8th November (13:00 - 14:00) 7.5 miles 	
- Any District -	•		



Organisations	
Sport or Activity:	~
Walking	•
Location:	~
20 miles • of M11 3FF	
District:	~
- Any District -	•
Ward:	~
- Any Ward -	•
Date:	~
Anytime Today	
This Weekend O Next 7 Days Between Selected Dates	0
From to To	

Sorry, we don't have any upcoming activity sessions that match your search, why not search for a local club, group or organisation instead?

You can also add your club, group or organisation and its activity sessions to our directory.

See Also...

British Mountaineering Council

Y Governing Body

The BMC (British Mountaineering Council) works on behalf of hillwalkers, climbers and mountaineers (including ski mountaineers) in England and Wales.



• 4.4 miles

Britain on Foot

Britain on Foot is a campaign to inspire our nation. A campaign that'll encourage more people in Britain to get active outdoors.

• 8.4 miles





What exactly gets published?

Example data types

		I ₁ I	\bigcirc			•
Events	Sessions	Facilities	Leagues and Ringers	Courses	Online Classes	Routes

Example data properties



Provider	Endpoint	Uses paging spec? Uses opportu model?	-	Summary	\$ Issues	Licence	OpenActive
1610 Active	S Up	🔮 Yes 💽 Ye	s Ves	View	1	(C) BY	open/ terre
Active Life Ltd	Vp	Yes Yes	s Yes	View	-	CC) BY	
activeNewham	🔮 Up	Yes Yes	s Yes	View	<u>0</u>	CC) BY	
Bookwhen Ltd	🔮 Up	Yes Yes	s Yes	View	2	CC) BY	
British Cycling	🔮 <u>Up</u>	Yes Yes	s Yes	View	<u>6</u>	CC) BY	
British Orienteering	🔮 Up	Yes 🙁 No	No 🙁 No	View	2	CC) BY	
British Triathlon	🔮 Up	Yes Yes	s Yes	View	<u>0</u>	CC) BY	
EMD UK	🔮 Up	Yes Yes	s 🙁 No	View	<u>0</u>	CC) BY	
England Athletics	🔮 Up	Yes Yes	s Yes	View	2	(C) BY	
England Netball	Vp	Yes Yes	s Yes	View	2	(C) BY	
Everyone Active - Sports and Leisure Management LTD		Yes Yes	s Ves	View	<u>4</u>	(C) BY	

Some organisations using open data





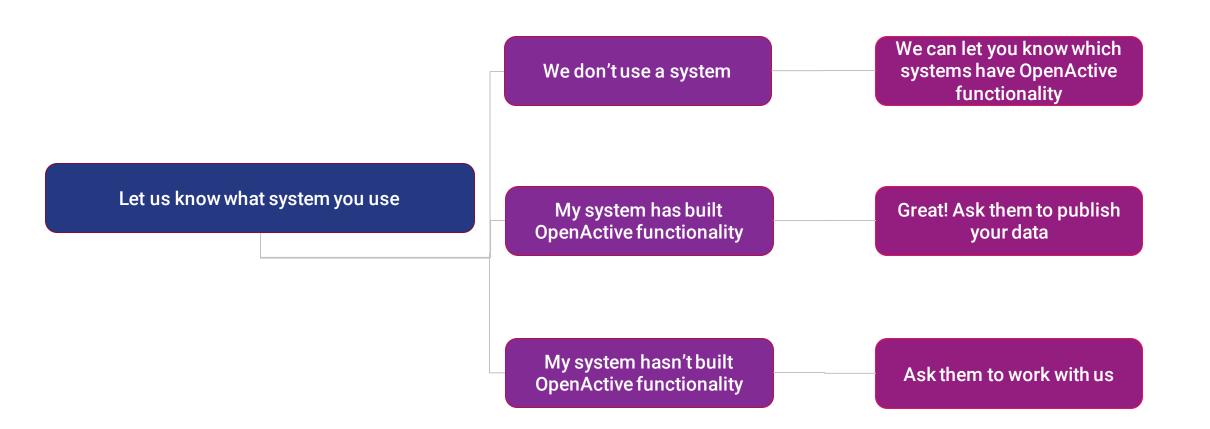
Mythbusting



Doesn't this risk sharing personal data?	The focus of OpenActive is on opportunity data, not personal data. This information is likely already visible to the public
Are people are putting their data into one big OpenActive platform?	OpenActive data is being used by lots of different types of products and services - all meeting different consumer needs
Shouldn't everyone just come to my website?	The more places the data can be found, the more likely you'll be able to reach different types of consumers
If I publish my data, I won't have control over it, or people might pretend to be me?	The open data licence expressly forbids third parties from imitating you or claiming to be your company




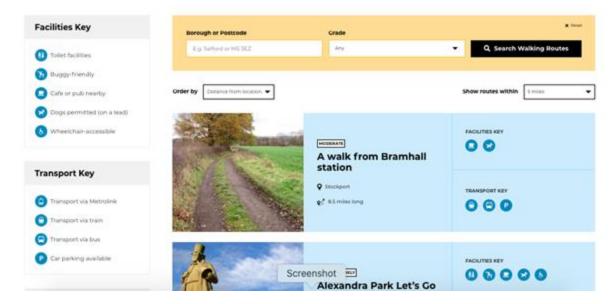
How to open your data



Routes

Curated opportunities





Not just a map







Routes - what's required?

- Name of route
- Who provided it
- Description
- Activities e.g. cycling, walking, running
- Distance
- Starting point
- Map/ Geo path



Routes - what's recommended?

- When it was published
- Last modified
- Who has verified it
- Indicative duration
- Accessibility
- Gradient
- Surface type
- Amenities



Routes - what's optional?

- Who published it
- Points of interest
- Difficulty level
- Categories e.g. family, forest walk
- Access restrictions
- Suggested equipment
- Images
- Reviews

Routes - what's next?

- See specification <u>here</u> (editor's draft)
- (Final specification due mid November
- Let us know what system you use to

collect/ publish routes and we can advise

you how to publish these as open data







Questions?

Thank you

@openactiveio hello@openactive.io

Appendices (if required)

New data and systems poised to open data



Implementing routes Have opened opportunity data specification Lancaster University NOTO EK liveFITNESS liveSPORT liveLIFE BwD LEISURE 🚯 🕜 🍣 Inspire Parkwood ISURE National **Jubilee Hall** $\Delta CT_{i}/E$ Trust TAMESIDE



Opening opportunity

data soon









Open Data Tick the box

2 Book

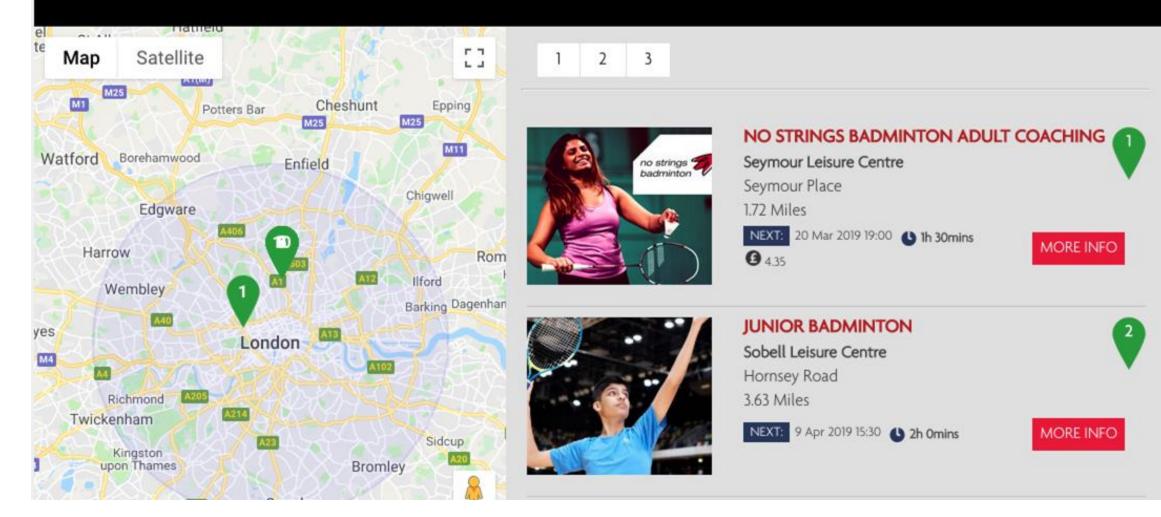




Open Data Tick the box



YOUR SEARCH RESULTS: 29 BADMINTON OPPORTUNITIES NEAR YOU





Open Data Tick the box

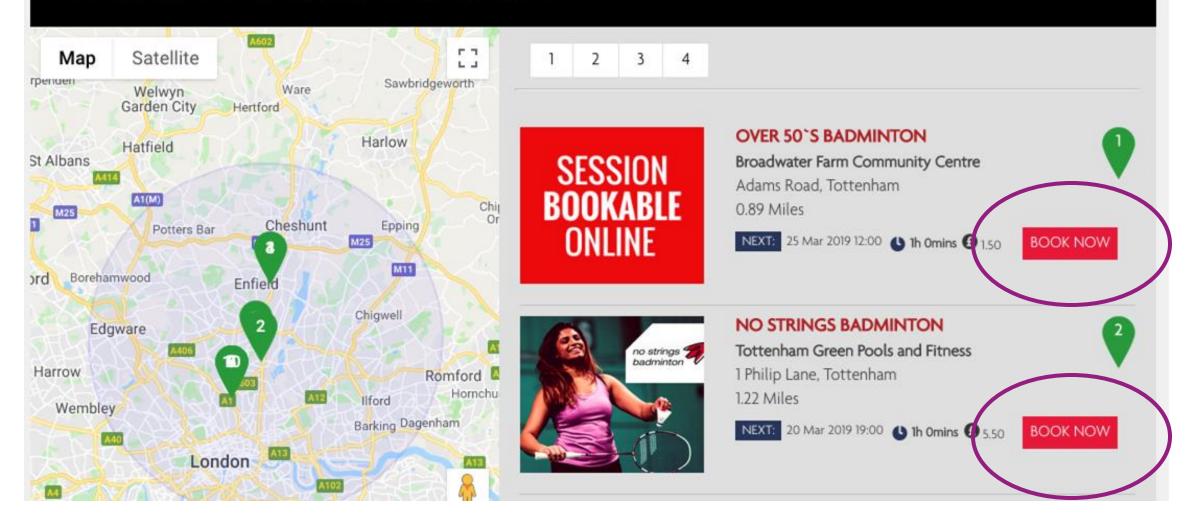
2 Book



2 Book

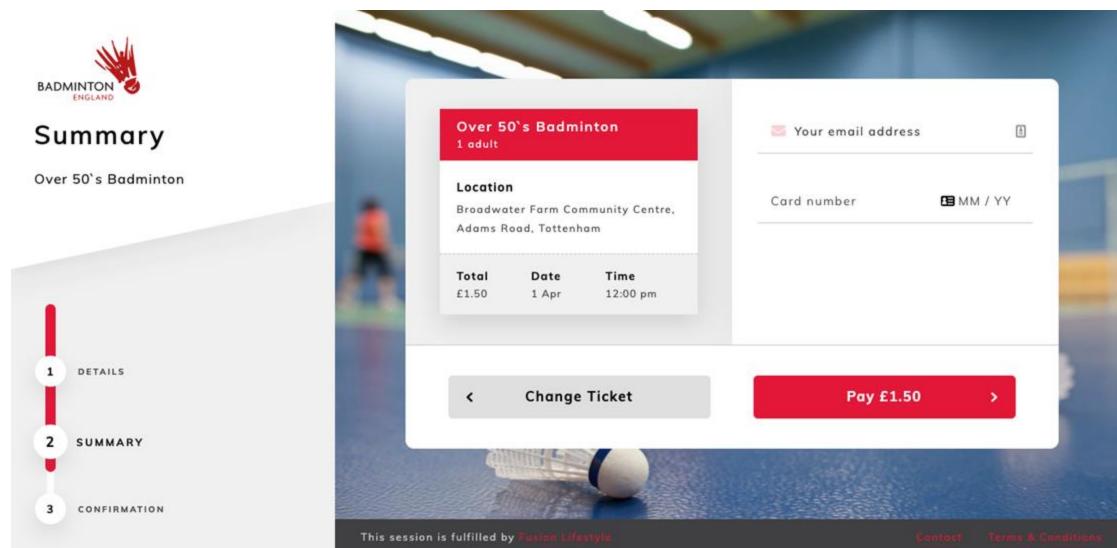


YOUR SEARCH RESULTS: 31 BADMINTON OPPORTUNITIES NEAR YOU







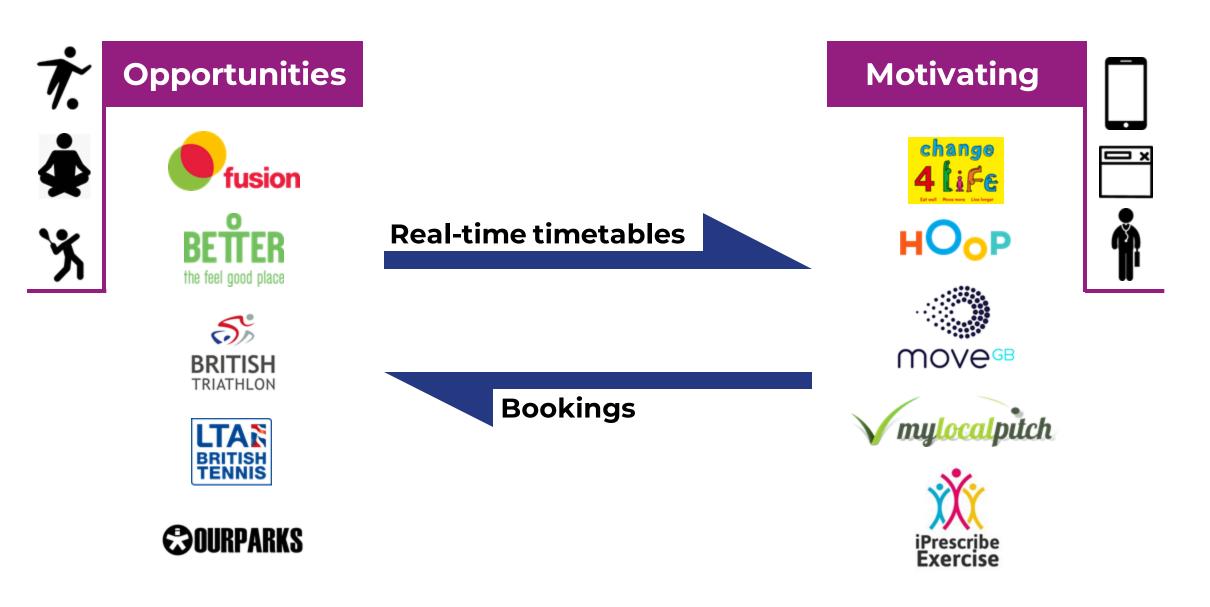




Open Data Tick the box

2 Book





Booking implementations - who's involved

